

Revitalizing The Homestake District of South Dakota





INVESTOR PRESENTATION

September 13 - 16, 2022



NYSE American: DC

dakotagoldcorp.com

DISCLAIMER



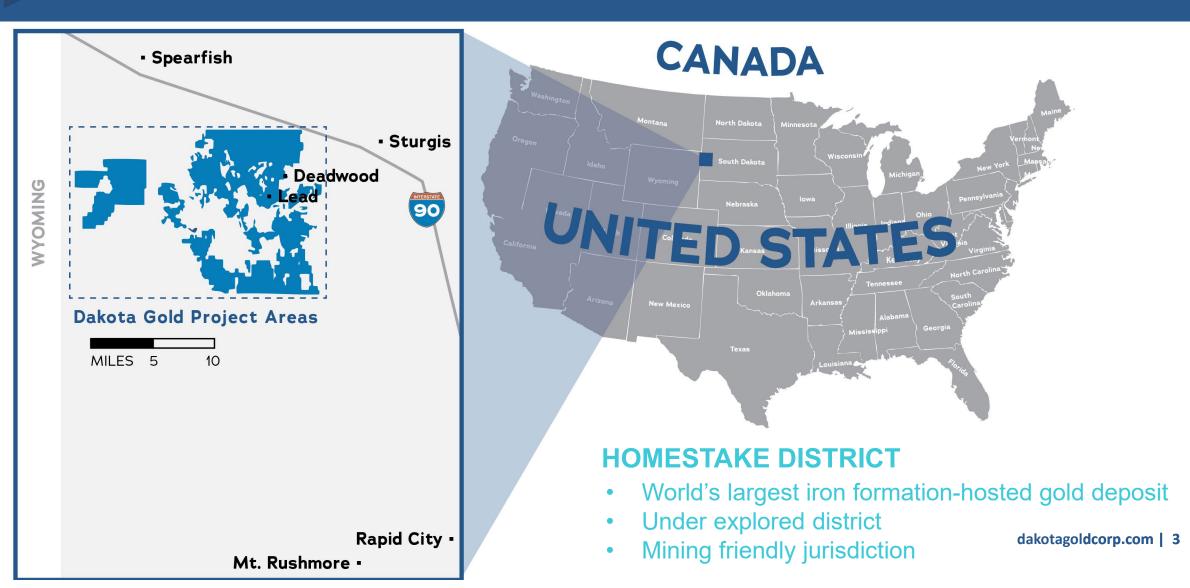
Forward-Looking Statements

This communication contains forward-looking statements within the meaning of Section 27A of the Securities Act of 1933, as amended, and Section 21E of the Securities Exchange Act of 1934, as amended, including the statements regarding Dakota Gold Corp.'s ("Dakota Gold", or the "Company") option agreements with Barrick Gold Corporation ("Barrick") and the Company's future exploration plans. These forward-looking statements are based on assumptions and expectations that may not be realized and are inherently subject to numerous risks and uncertainties, which could cause actual results to differ materially from these statements. These risks and uncertainties include, among others, the Company's ability to exercise the options with Barrick, the timing of the exercise of the options, the consideration for the options, Barrick's ownership interest in the Company's ability to exercise the option properties and the Company's use of historic data, the Company's exploration plans and the potential of its projects, the state of the economy and financial markets generally and the effect on our industry, and the market for our common stock. The foregoing list is not exhaustive. For additional information regarding factors that we file with the SEC. We caution investors not to place undue reliance on the forward-looking statements, whether as a result of new information, future events or otherwise, except as may be required by law.

All references to "\$" in this presentation are to U.S. dollars unless otherwise stated.

DAKOTA GOLD PROJECT AREAS Homestake District, South Dakota, USA





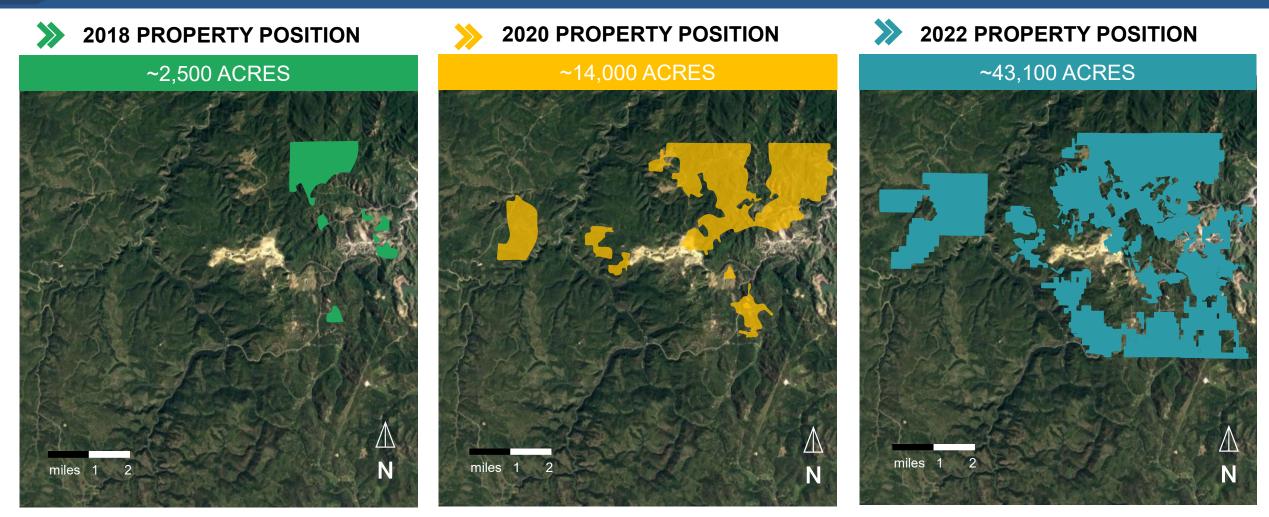
THE DAKOTA GOLD HOMESTAKE ADVANTAGE



HOME OF THE **EXPERIENCED** +\$35 MILLION LARGE PROSPECTIVE **BARRICK OPTION HOMESTAKE MINE** LEADERSHIP TEAM **CASH BALANCE*** LAND PACKAGE AGREEMENTS BARRICK **SOUTH DAKOTA** Exclusive access to 145 +40M ounce gold producer +43 thousand acre Local leadership Strong cash balance years of historical property position exploration data World's largest iron Homestake Mine · Years of catalyst with no formation-hosted gold Drilling several targets over experience dilution Including \$70M exploration deposit next 12 months investment in 1980's & 90's Track record of finding • Over 145 years Potential to re-purpose district-scale projects of continuous mining existing disturbed mineral · Shareholder alignment property Safe, low-cost jurisdiction 30% management ownership

PROPERTY POSITION EVOLUTION Rapid Growth to over ~43,100 Mineral Acres





*Dakota Gold does not own all surface rights or mineral rights associated with the Project Areas outlined above. The images above are for illustrative purposes and do not represent an exact description of surface and mineral rights.

HOMESTAKE CORRIDOR PROPERTY Revitalizing The Homestake District – Over 45M Oz Gold Produced



TINTON

Significance to Dakota Gold

miles

- Target defined by Homestake Mining Company's Structural Corridor and City Creek Drill Programs in the 1980-90's (~230,000 ft of drilling).
- Multiple zones of gold mineralization in repeating fold structures (best intercept was 24 ft @ 0.204 Oz/ton Au).
- Continuous extension of the iron formation-host from the Homestake Gold Mine.

BLIND GOLD

HOMESTAKE FORMATION

projected to the surface of the precambrian unconformity

RICHMOND HILL

~172,000 Oz produced

WHARF MINE

4 million Oz produced (currently in production)

MAITLAND MINE

~200,000 Oz produced

Deadwood

HOMESTAKE MINE

Lead

produced

~40 million Oz

GILT EDGE ~282,000 Oz produced

LEGEND

2

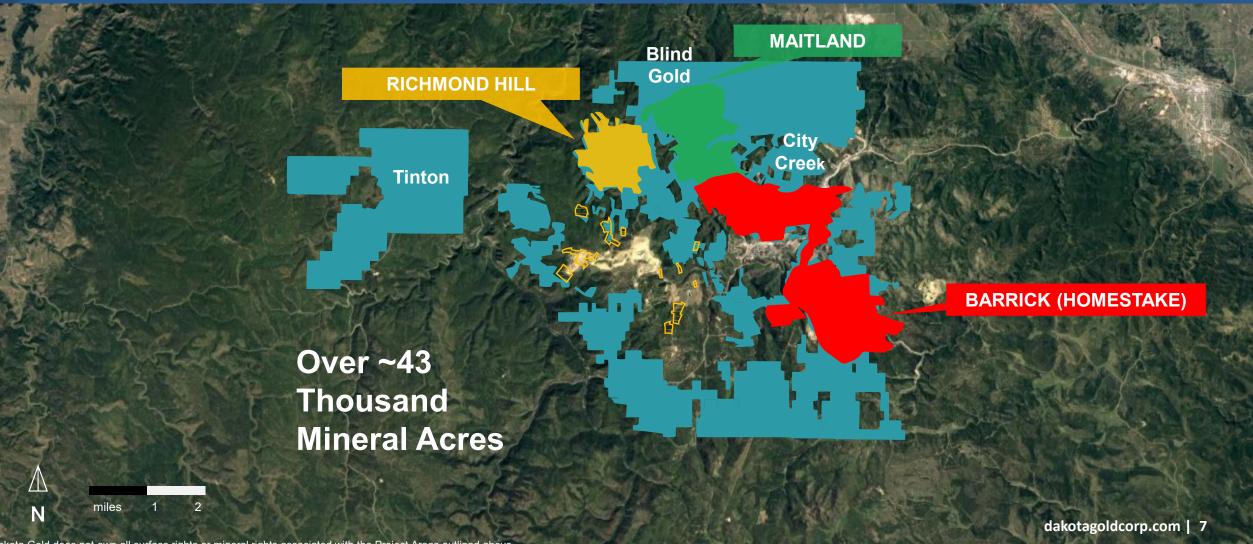
DAKOTA
OBARRICK
GOLD
ORICHMON

BARRICK RICHMOND HILL

UR OAGNICO EAGLE

DAKOTA GOLD'S PROPERTY MAP Key project areas





*Dakota Gold does not own all surface rights or mineral rights associated with the Project Areas outlined above. The images above are for illustrative purposes and do not represent an exact description of surface and mineral rights

BARRICK AGREEMENTS



MAITLAND PURCHASE AGREEMENT October 26, 2020

- \$3.5 million cash, issued 750,000 shares and granted a 2.5% NSR in exchange for the 2,112 mineral-acre Maitland project to Barrick.
- Initial Phase 1 drill program of 16-20 holes for 90,000 feet now underway.

THREE-YEAR SURFACE BARRICK OPTION AGREEMENT September 7, 2021

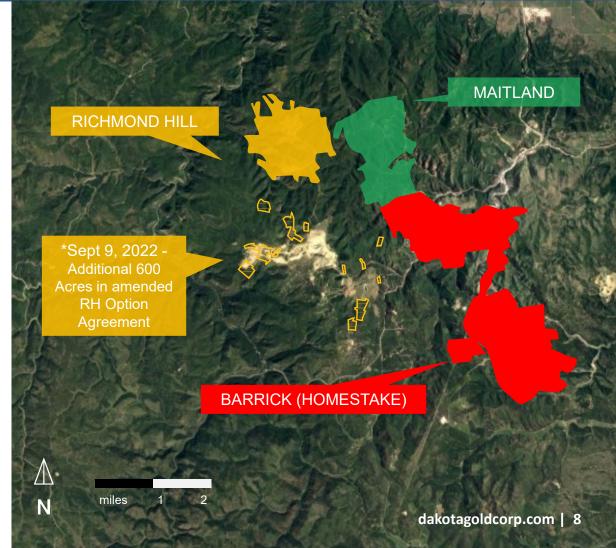
- \$1.3M paid in cash and issued 1 million shares to acquire 4,261 acres of surface rights with attendant facilities and data.
- Provides for exclusive access to Homestake's extensive historic data sets which chronicle its 145-year exploration and mining history throughout South Dakota.

FOUR AND A HALF-YEAR RICHMOND HILL OPTION AGREEMENT

October 14, 2021 / September 9, 2022

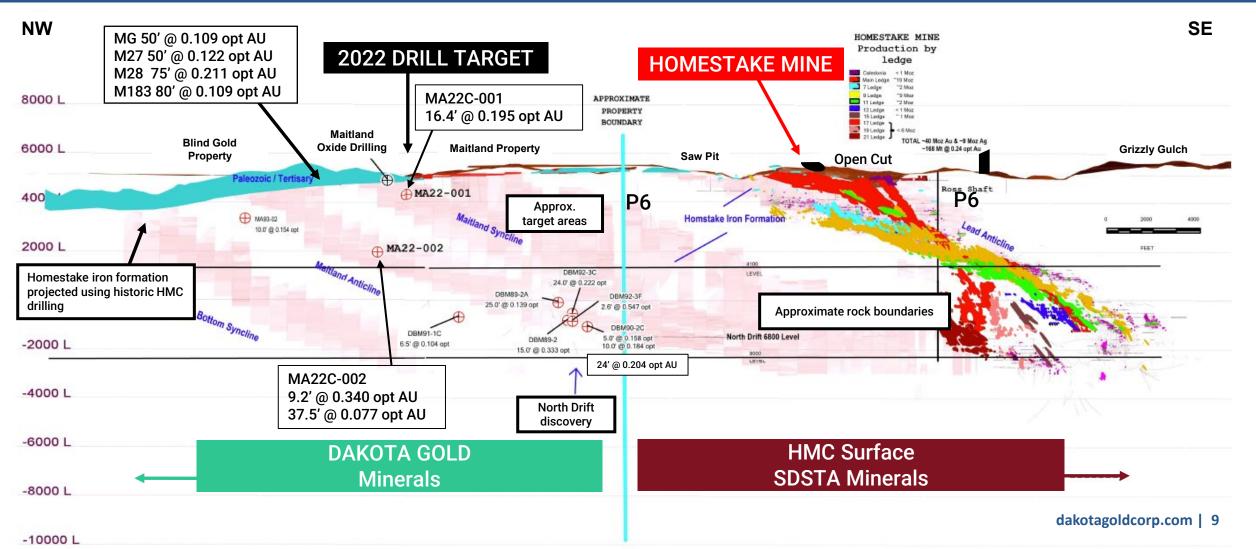
- Oct 14, 2021 Original 3-year option agreement. Issued 400,000 share to acquire 2,126 acres of surface and mineral rights with facilities.
- The Company may exercise the option by assuming all of the liabilities and issue an additional 400,000 shares and grant a 1% NSR.
- Sept 9, 2022 Amended option agreement. 18-month extension on original 3-year option term pushing date to Mar 7, 2026. Issued 180,000 shares for additional 600 acres for a total of 2,726 acres.

*Dakota Gold does not own all surface rights or mineral rights associated with the Project Areas outlined in the image. The images are for illustrative purposes and do not represent an exact description of surface and mineral rights.



LONG SECTION – HOMESTAKE CORRIDOR





*See news release dated Jun 2, 2022 and Sept 8, 2022

MAITLAND GOLD PROPERTY



Maitland Opportunity

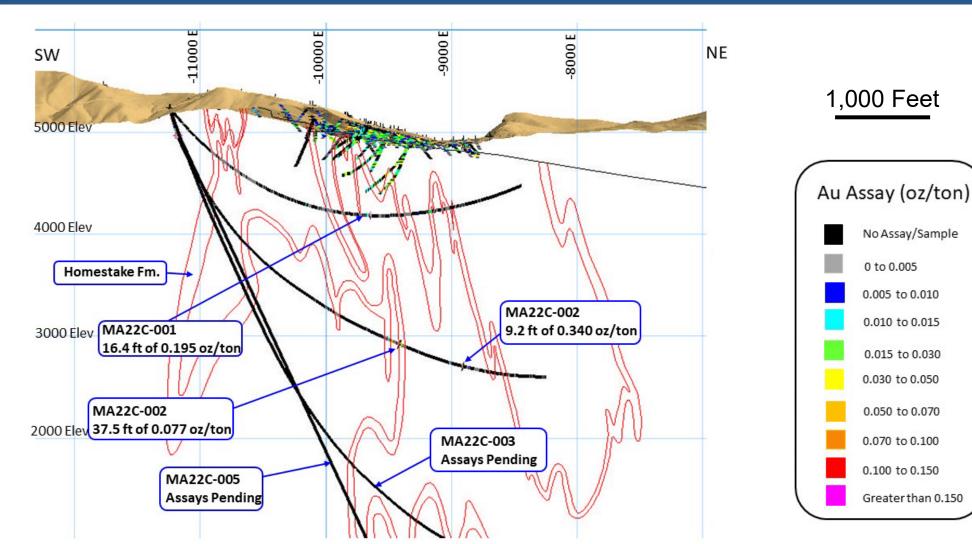
- 2,112 mineral-acre Maitland Gold Property contiguous to the historic Homestake Mine.
- The property from Homestake Mining Company of California (Barrick Gold) in 2020.
- Continuous iron formation host rock extending north from Homestake Mine.
- Exploration Focus for Homestake Mining Company's growth strategy in the 1990's.

dakotagoldcorp.com

MAITLAND DRILL HOLE MA22C-001 & MA22C-002

With historical Homestake Mining Company drilling Cross-section View Looking Northwest





dakotagoldcorp.com | 11

*See news release dated Jun 2, 2022 and Sept 8, 2022

RICHMOND HILL PROPERTY



HOMESTAKE FORMATION

RICHMOND HILL

N

miles

*Sept 9, 2022 - Additional 600 Acres in amended RH Option Agreement

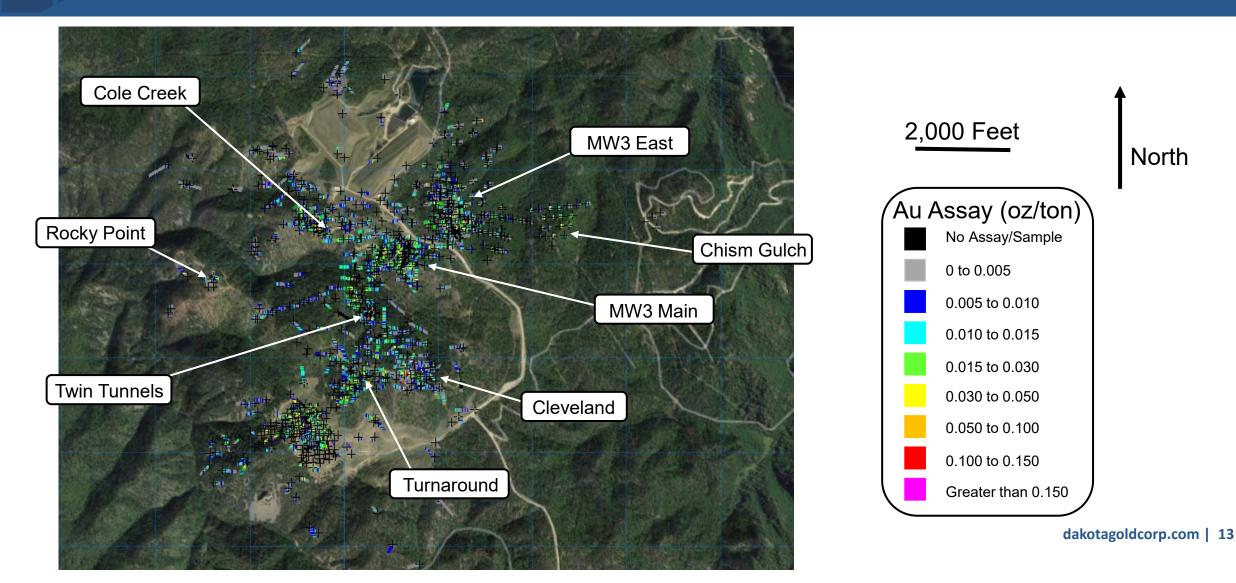
WHARF MINE

- Increases Dakota Gold's property package to 43,100 mineral acres, the largest property package in the Homestake District.
- Three target types recognized on the Richmond Hill Property:
 - 1. Pre-Cambrian Iron Formation.
 - 2. Tertiary mineralization (oxide and sulfide).
 - 3. Breccia pipes (breccias are open at depth with a potential high-grade component).
- Initial Phase I drill program
 - 1. Approximately 20 core holes.
 - 2. Approximately 23,000 feet.
 - 3. Total phase I budget US \$3,130,000.
 - 4. Commence drilling late March.

*Dakota Gold does not own all surface rights or mineral rights associated with the Project Areas outlined in the image. The images are for illustrative purposes and do not represent an exact description of surface and mineral rights.

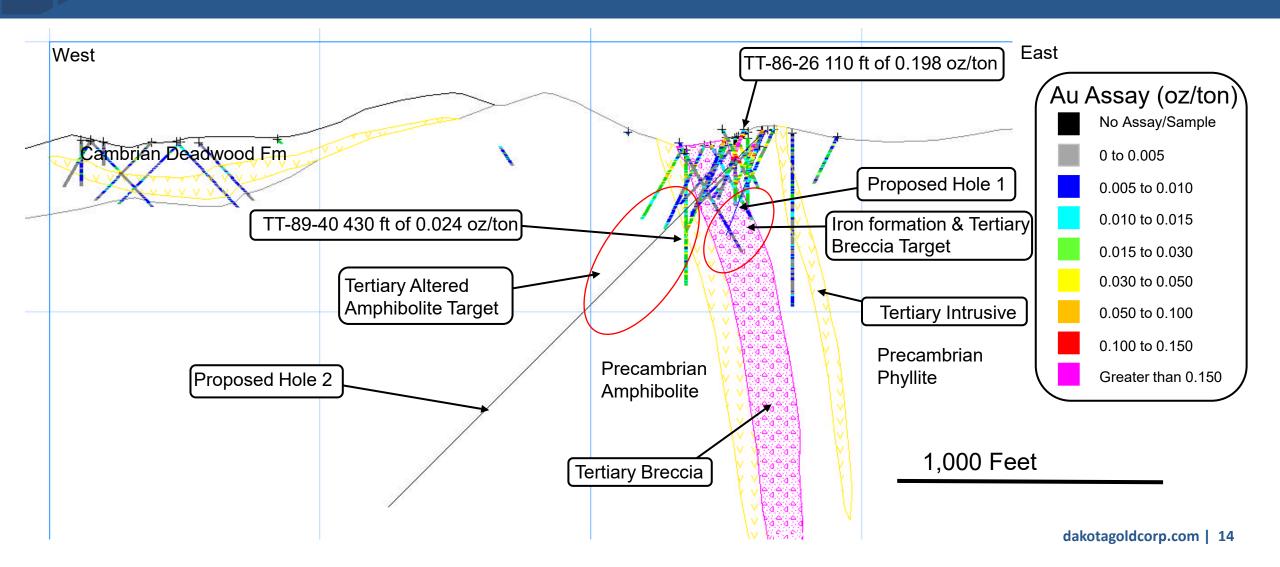
HISTORIC RESOURCES AT RICHMOND HILL Plan View





HISTORIC RESOURCES AT RICHMOND HILL Cross Section





ENVIRONMENTAL, SOCIAL AND GOVERNANCE



REPURPOSING

We purchased the historic Roundhouse building and electrical substations in Lead to serve as the main office and core logging facility, respectively.





COMMUNITY

We provide support to several community organizations in the Lead and Deadwood area, and the South Dakota School of Mines.

JOBS


We currently employ over twenty people and multiple local contractors who live and work in the State.

TRANSPARENCY

We build transparent relationships with community groups, elected officials, and special interest groups.

OUTREACH

We developed a strategic philanthropic and outreach plan to actively support community, regional and state efforts.



"As a local South Dakota company, operating within an ESG framework isn't just part of our business, it is a natural extension of our culture and values. We are part of the community and have every incentive to treat our community and our environment with the utmost care and respect."

Steve O'Rourke Co-Chair, Director

CAPITAL STRUCTURE & SHAREHOLDERS Entering Next Era of Homestake District Gold Exploration



(in millions)

72.0

3.3

0.3

7.6

83.2

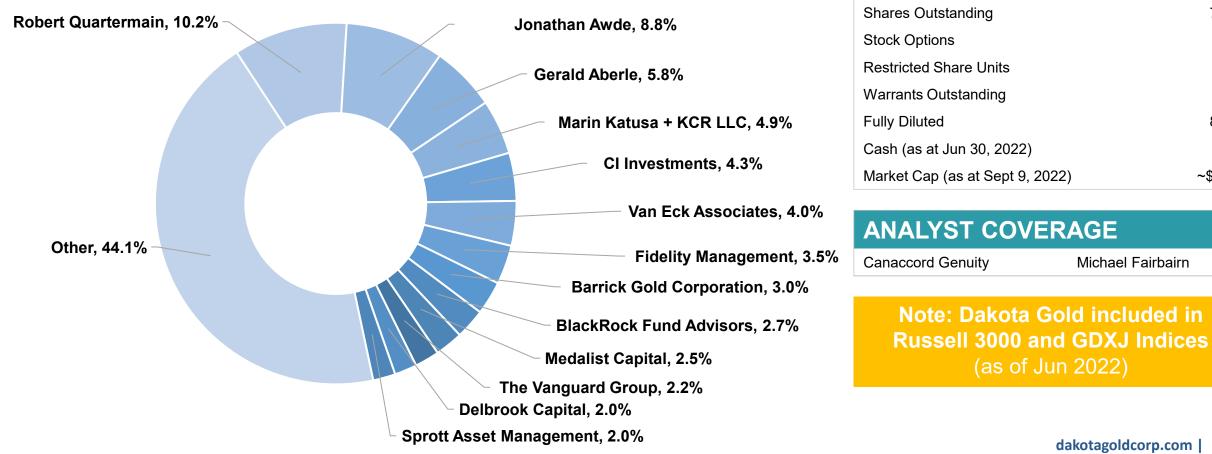
\$35

~\$275

CAPITAL STRUCTURE

(Sept 1, 2022)

SHAREHOLDERS (Sept 1, 2022)



dakotagoldcorp.com | 16

CAPITAL STRUCTURE & SHAREHOLDERS Management and Advisors Own ~30%; Full Alignment with Shareholders



BOARD OF DIRECTORS	Robert Quartermain Co-Chair, Director	Past Executive Chairman of Pretium Resources Inc.	Jennifer Grafton Director	Senior VP & Associate General Counsel of E2open Parent Holdings Inc.
	Stephen O'Rourke Co-Chair, Director	Former President of Global Petroleum Exploration for BHP Billiton.	Amy Koenig <i>Director</i>	VP, Governance, Corporate Secretary & Deputy General Counsel for Black Hills Corporation. Director for Children's Home Society of
	Jonathan Awde President, CEO, Director	Co-founder, Director and past CEO and President of Gold Standard Ventures Corp.	Alias Sakusadan	South Dakota.
	Gerald Aberle COO, Director	Homestake Mining Company (22 years). Co-founder of DTRC.	Alice Schroeder Director	Serves or has served on numerous public company boards including Carbon Streaming Corp., Natus Medical Inc., HSBC North America Holdings Inc., and Prudential plc.
MANAGEMENT	Shawn Campbell CFO	Former Chief Financial Officer of GT Gold Corp. Experience with both Goldcorp and Newmont.	Elizabeth Sailer VP, External Relations	Director of South Dakota School of Mines and Technology Center for Alumni Relations Advancement.
	James Berry VP, Exploration	Worked for Barrick at Homestake and for Gold Corp at Wharf, in the Homestake District. Previously VP, Exploration for Remarco Minerals.	Daniel Cherniak Director of Legal, Corporate Secretary	Specialty in M&A, corporate finance, & corporate governance. Practiced law in Canada at major and boutique firms.
	Mark Rantapaa Operations Manager	Operations Manager of Black Hills Operations at DTRC. Over 25 years with Barrick Gold Corporation.	Ron Everett Business Manager	Mayor of Lead, and former Administration Manager of Wharf Mine and Richmond Hill Mine.
	Bill Gehlen Director of Geology	Former Manager, Corporate Development at Gold Standard Ventures and former Manager, Resource Development with OceanaGold.	Carling Gaze VP of IR and Corp Communications	Former Senior Investor Relations and Corporate Communications Associate of Pretium Resources Inc.
TECH. ADVISORS	Mac Jackson Consultant	Former Chief Geologist for Gold Standard Ventures and Senior Geologist for Newmont.	Todd Duex Geologist/	Exploration Manager, Richmond Hill Mine, and Closure Manager, Homestake Mine (Barrick).
	John Norby Geologist	Former Chief Geologist at Gold Standard Ventures and former Senior Geologist at Victoria Gold.	Environmental Mike Terry Geologist	PHD in Geology. Homestake exploration geologist and professor at South Dakota School of Mines. dakotagoldcorp.com 17

COMPANY OUTLOOK AND CATALYSTS



EXPLORATION ACTIVITY FOR 2022

MAITLAND

- Drilling Program south and north of Maitland Mine to Blind Gold.
- Phase I core drilling program up-plunge of north drift discovery.
- Continued field programs.

RICHMOND HILL

- Phase I and Phase II Recon Core Drilling Program.
- Complete geophysical modeling based on Maitland modeling.
- Continued field programs and historic resource validation programs.

CITY CREEK/HOMESTAKE UNCONFORMITY

- Phase I Recon Core Drilling Program in target area.
- · Continue geophysical modeling based on Maitland modeling.
- · Continued field programs north of leach pads.

BLIND GOLD

- Develop plans for Phase II Recon Core Drilling Program.
- Commence permitting for 2023/24 Phase II Program.
- · Geophysical modeling based on Maitland modeling.
- Field mapping and sampling programs.

TINTON

- Develop plans for Phase I Recon Core Drilling Program commence. Permitting for 2023/24 Phase I Program.
- · Geophysical modeling based and extensive field mapping and sampling.

HOMESTAKE DISTRICT

- Continue historic data compilation.
- Target Assessment/Advancement work on less mature projects.
- Soil and Outcrop Sampling Programs and field mapping.




- 1. +\$15 million exploration program underway.
 - Three drills currently operating.
 - In process of securing fourth drill rig for placement at Richmond Hill.
- 2. Digitizing and integrating historic data.

DAKOTA GOLD

MEDIA AND INVESTOR RELATIONS Jonathan Awde C +1 604 761 5251 E jawde@dakotagoldcorp.com

LEAD MAIN OFFICE 106 Glendale Drive, Suite A, Lead, South Dakota, 57754, USA

VANCOUVER OFFICE 1588 609 Granville Street, Vancouver, British Columbia, V7Y 1G5, Canada





linkedin.com/company/dakotagold/

dakotagoldcorp.com

